



Report 20 January 2021



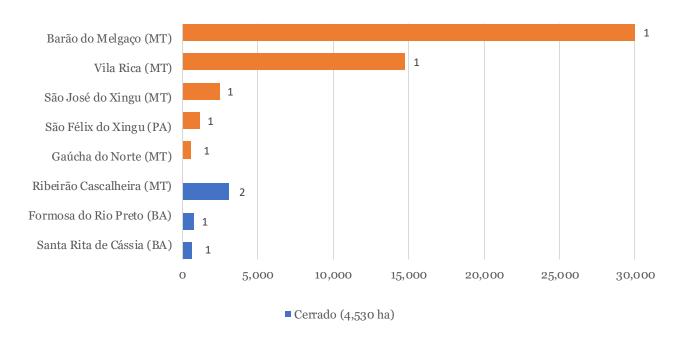
aidenvironment **Waxman** 

## **Executive Summary**

The 9 deforestation cases selected for this Rapid Response report highlight the clearing of native vegetation linked to soy and cattle supply chains in Brazil. Four cases are located in the Cerrado biome, in Bahia and Mato Grosso states, and five cases are located in the Amazon biome, in Mato Grosso and Pará states. The cases cover a total clearance of 53,564 ha of native vegetation (49,034 ha in the Amazon biome, of which 30,024 is located in one single property, and 4,530 ha in the Cerrado biome.)

The 9 cases of native vegetation clearance presented in this report were selected through the analysis of deforestation alerts data from DETER (Brazil's System for Monitoring Deforestation in Real Time) and PRODES (Brazil's Program for Deforestation Calculations) observed between September 5 and 23, 2020. Native vegetation clearance alerts considered in this report were visually confirmed.

### Cases and clearance (ha) per municipality



Rapid Response: Soy & Cattle - Report 20 - November 2020 (based on alerts from September 2020)

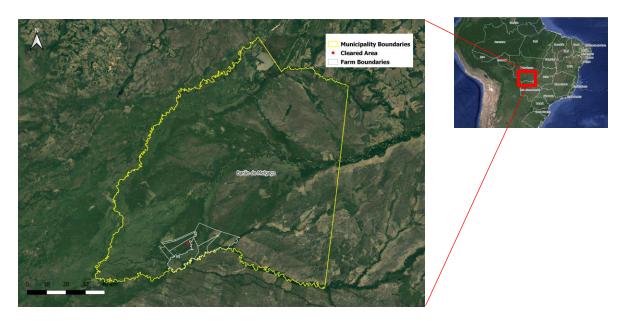
## **Table of Contents**

	Amazon biome	Supply chain link (level of certainty)*	Soy trader / Beef processor	Page
1.	Fazenda Pindaival Barão de Melgaço (Mato Grosso)	Medium	Marfrig, JBS, Minerva	4
2.	<b>Fazenda Pontal do Rio Areia II</b> Vila Rica (Mato Grosso)	Low / High	Glencore / JBS	7
3.	Fazenda Aliança and Fazenda Nova Aliança São José do Xingu (Mato Grosso)	Medium	JBS	9
4.	Fazenda Gamela São Félix do Xingu (Pará)	Medium	Marfrig	11
5.	<b>Fazenda Vó Jovita</b> Gaúcha do Norte (Mato Grosso)	Low / High	Cargill, Bunge / JBS, Marfrig	14
	Cerrado biome			
6.	Fazenda Sevilha I and Fazenda Sevilha II Ribeirão Cascalheira (Mato Grosso)	-	-	17
7•	<b>Fazenda Santana</b> Ribeirão Cascalheira (Mato Grosso)	High	JBS, Marfrig	20
8.	Fazenda Santo Cristo II Formosa do Rio Preto (Bahia)	High / Low	Cargill / JBS	22
9.	<b>Fazenda Sobradinho</b> Santa Rita de Cássia (Bahia)	-	-	25

<sup>\*</sup>According to the qualitative research conducted on each case in the report

# **Amazon** biome

#### **Property Location**



Y ellow border – boundary of Barão do Melgaço (Mato Grosso)/ White border – boundary of Fazenda Pindaival / Red dot – location of cleared area

#### Alert Imagery (before and after clearance)

#### 24 Aug 2020



Source: European Union, contains modified Copernicus Sentinel data 2020, processed with EO Browser

#### Fires on 29 Aug 2020

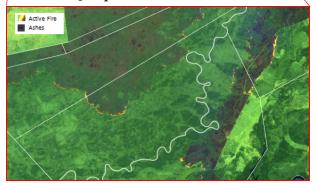


#### 18 Oct 2020



Source: European Union, contains modified Copernicus Sentinel data 2020, processed with EO Browser

#### Fires on 03 Sep 2020



Source: European Union, contains modified Copernicus Sentinel data 2020, processed with EO Browser

### 1. Fazenda Pindaival





Gene	eral Information						
Drop	erty; Registry; CAR	Fazenda Pindaival			9040230065300		
riope	erty, Registry, CAR	CAR	-				
	ha); Coordinates	58,339			-56.29623, -17.17043		
	Clearance						
	dofclearing	24 Aug to 18 Oct 20	20				
Size (	ha); Coordinates	30,024			-56.27134, -17.14809		
Insid	e Forest Code protected areas	Yes	30,024 APP	ha ınsıde decl	ared Legal Reserveand		
	ofvegetation	Woody-grass Savan	na				
	lStatus						
	rgoes	No	-				
	onmental fines	No	-		-		
	al Reserves	No	-				
	enous Lands	No	-				
	ity for biodiversity conservation	Very high					
Own	ership						
Comp	any group	J Mansur Pecuária ( Societárias, Rio Azu	l Pecuár	ia			
Other	linked properties	5 other properties, totaling at least 9,952 ha. In Camapuã (MS): Fazenda Império (unknown area). In Campo verde (MT): Fazenda Pocinho (unknown area). In Poxoréo (MT): Fazenda Vitória (unknown area). In Santo Antônio do Leverger (MT): Fazenda Pedra Grande (unknown area). In Barão do Melgaço (MT): Fazenda					
				a). In Barão d	o Melgaço (MT): Fazenda		
Supp	oly Chain	Piranhas (9,952 ha)		a). In Barão d	o Melgaço (MT): Fazenda		
	oly Chain commodity			a). In Barão d	o Melgaço (MT): Fazenda		
Main Confi	commodity rmed supply chain link, level of	Piranhas (9,952 ha)		a). In Barão d Medium	o Melgaço (MT): Fazenda Marfrig, JBS, Minerva		
Main Confi	commodity	Piranhas (9,952 ha) Beef					
Main Confi certa	commodity rmed supply chain link, level of inty, and trader	Piranhas (9,952 ha) Beef					
Main Confi certa	commodity rmed supply chain link, level of inty, and trader Main exporters (municipality) Warehouses within 50 km	Piranhas (9,952 ha)  Beef Yes					
Main Confi certa	commodity rmed supply chain link, level of inty, and trader Main exporters (municipality) Warehouses within 50 km radius	Piranhas (9,952 ha)  Beef Yes		Medium			
Main Confi certa Soy	commodity rmed supply chain link, level of inty, and trader Main exporters (municipality) Warehouses within 50 km radius Supply chain details	Piranhas (9,952 ha)  Beef Yes  No warehouses  Minerva (38%), JBS	(27%), I	Medium  Marfrig (4%)  Durced from B	Marfrig, JBS, Minerva		
Main Confi certa Soy Beef	rmed supply chain link, level of inty, and trader  Main exporters (municipality)  Warehouses within 50 km radius  Supply chain details  Main exporters (municipality)  Slaughterhouses sourcing from	Beef Yes  No warehouses  Minerva (38%), JBS 5 different beef proce.g. 1 owned by JBS Linked farms Fazen Grande (Santo Antô (Barão de Melgaço - Poçinhos (Campo V slaughterhouses ow - MT), 2 slaughterh Paranatinga - MT), 3	(27%), I cessors so in MT (P da Vitór nio do L MT) sup erde - M' ned by J ouses ow and 1 slan through	Medium  Marfrig (4%) Durced from B edra Preta) ia (Poxoréo - M everger - MT) oplied another f) that then in BS (Pedra Pre- rned by Miner ighterhouse of	Marfrig, JBS, Minerva  Barão de Melgaço in 2019  MT), Fazenda Pedra and Fazenda Piranhas r linked farm, Fazenda adirectly supplied 2 ta - MT, Barra do Garças va (Várzea Grande - MT, bwned by Marfrig bnos Fartura (Campo		

# **1. Fazenda Pindaival**Barão de Melgaço (Mato Grosso)



J Mansur Pecuária is active in cattle with at least 5 properties in Mato Grosso, and are indirect suppliers to JBS, Minerva and Marfrig (through Fazenda Fartura, owned by Grupo Bom Futuro.) The family is originally from Paraná (1). In 1999, J Mansur Pecuária bought Fazenda Piranhas, also in Barão de Melgaço (MT), from Antonio Raulino de Souza Filho, who passed away years later. In 2017, J Mansur Pecuária filed an "adverse possession" lawsuit arguing that, although it had paid for the property, the company did not have the full ownership of the area. Fazenda Pindaival is mentioned in the lawsuit (2). João Abib Mansur, one of the owners of J Mansur Agropecuária, is also owner of MG Construtora, with several public contracts with the state of Mato Grosso do Sul (3). In 2011, he was honoured with title of "citizen" of Mato Grosso do Sul (4). In 2016, he was called by the Organized Crime Special Working Group (GAECO) to testify in an inquiry of Operation Midas that investigated a corruption scheme involving public contracts signed by the former mayor of Campo Grande (5), but he was not prosecuted in the case.

<sup>(1)</sup> https://xeretando.com.br/noticiaLer/13811

<sup>(2)</sup> https://www.jusbrasil.com.br/diarios/164105903/djmt-pri-seg-ter-entrancia-11-10-2017-pg-613?ref=serp

<sup>(3)</sup> https://www.midiamax.com.br/geral/2011/governo-contrata-mg-construtora-por-r-55-milhoes-para-obra-em-anel-viario-de-caarapo

<sup>(4)</sup> https://al.ms.gov.br/Noticias/66402/parlamentares-entregam-titulo-a-personalidade-agropecuaria

<sup>(5)</sup> https://paginabrazil.com/joao-amorim-3o-processo-com-2a-fase-de-acao-contra-procurador-da-camara/

### 2. Fazenda Pontal do Rio Areia II Vila Rica (Mato Grosso)



#### **Property Location**



Y ellow border – boundary of Vila Rica(Mato Grosso)/ White border – boundary of Fazenda Pontal do Rio Areia II / Red dot – location of cleared area

#### Alert Imagery (before and after clearance)

12 Jul 2020



Source: European Union, contains modified Copernicus Sentinel data 2 020, processed with EO Browser

30 Sep 2020



Source: European Union, contains modified Copernicus Sentinel data 2020, processed with EO Browser

## 2. Fazenda Pontal do Rio Areia II





Gene	ral Information						
		Fazend	a Pontal do l	Rio Areia	II	9500500901824	
Prope	rty; Registry; CAR	CAR	CAR MT-5108600-CC283BEC8F			DB47 FCB5 8155FBB817 F175	
Size (h	na); Coordinates	18,116				-51.72987,-9.95030	
	Clearance						
	lofclearing	12 Jul t	o 30 Sep 202	20			
Size (h	na); Coordinates				-51.74753, -9.94350		
Inside	Forest Code protected areas	Yes		12,594 h APP	ıa inside decla	ared Legal Reserve and	
Type	ofvegetation	Ombro	philous Fore	est transi	tion		
Legal Status							
Embai		No		-			
	onmental fines	No		-		-	
	al Reserves	No		-			
Indige	enous Lands	No		-			
Priori	ty for biodiversity conservation	No					
Owne	ership						
Compa	any group	Goudoi Construtura e Incorporações, Goimal - Gouveia Industrial de Madeiras					
Other	linked properties	No link	ed propertie	s identif	ied		
Supp	ly Chain						
	commodity	Multipl	e				
	med supply chain link, level of nty, and trader	Yes			Low/ High	Glencore / JBS	
Soy	Main exporters (municipality)	Glenco	re (100%)				
	Warehouses within 50 km radius	4 warehouses e.g. 1 owned by Agropecuaria Flexas (25,180 MT), 1 by Transcap (12,609 MT)					
	Supply chain details	-					
					%), Marfrig (5		
	Slaughterhouses sourcing from municipality	rom 4 different beef processors sourced from Vila Rica in 2019 e.g. 3 owned by JBS in MT (Agua Boa, Confresa and Barra do Garças), 1 by Marfrig in MT (Nova Xavantina)					
	Supply chain details		y supplied ca sa - MT), in		slaughterhous	se owned by JBS	
Other	supply chain details	The pro 2020	perty has ru	ıral insuı	ances for cor	n production in 2019 and	

### **3. Fazenda Aliança and Fazenda Nova Aliança** São José do Xingu (Mato Grosso)



#### **Property Location**



Y ellow border – boundary of São José do Xingu (Mato Grosso)/ White border – boundary of Fazenda Aliança and Fazenda Nova Aliança / Red dot – location of cleared area

#### Alert Imagery (before and after clearance)



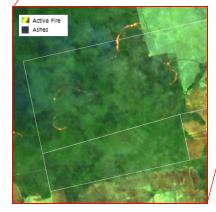
Source: European Union, contains modified Copernicus Sentinel data 2020, processed with EO Browser

#### 25 Sep 2020



Source: European Union, contains modified Copernicus Sentinel data 2020, processed with EO Browser

#### Fires on 15 Sep 2020



Source: European Union, contains modified Copernicus Sentinel data 2020, processed with EO Browser

### **3. Fazenda Aliança and Fazenda Nova Aliança** São José do Xingu (Mato Grosso)



<b>General Information</b>						
	Fazenda Al	iançaand Fazenda	a Nova Aliança	90	10590183413	
Property; Registry; CAR	CAR MT	-5107354-049B63	3C30186425C	9E6777854	AD4F9C78	
Size (ha); Coordinates	4,976	0 / 00 1 17			661, -10.74676	
Land Clearance						
Period of clearing	05 Sep to 2	5 Sep 2020				
Size (ha); Coordinates	2,463				928, -10.74903	
Inside Forest Code protected areas	Yes	1,623 ha APP	inside declar	ed Legal R	eserve and	
Type of vegetation	Ombrophil	ous Forest transit	ion			
Legal Status						
Embargoes	No	-				
Environmental fines	Yes (other links)	1 environmental of 206 ha of nativ a linked property	e vegetation i	n 2002 in	BRL 20,600	
Natural Reserves	No	-				
Indigenous Lands	No	-				
Priority for biodiversity conservation	n No					
Ownership						
Company group		ria Estrela do Xing				
Other linked properties	(MT): Faze ha), Fazend ha). In São Fazenda Ma area). In Sa	perties, totaling at nda Escondida (2, la Renata (unknov Félix do Araguaia arcelia V (4,450 ha nta Cruz do Xingu u (TO): unknown p	650 ha), Faze vn area), Faze (MT): Fazend a), Fazenda Sâ (MT): Fazend	nda Benja nda dos Vi la Marcélia ío Sebastiã	mim (10,720 leiras (1,940 a IV (5,710 ha), lo (unknown	
Supply Chain						
Main commodity	Beef					
Confirmed supply chain link, level of certainty, and trader	Yes		Medium	JBS		
Soy Main exporters (municipality	Amaggi (93	3%), Cargill (6%)				
Warehouses within 50 km radius	8 warehous (49,810 M)	ses e.g. 2 owned by Γ)	Cargill (33,5	5 MT), 1 by	Bunge	
Supply chain details	-					
Beef Main exporters (municipality	JBS (71%),	Minerva (7%), Ma	rfrig (6%)			
Slaughterhouses sourcing fro municipality	4 different beef processors sourced from São José do Xingu in 2019 e.g. 3 owned by JBS in MT (Agua Boa, Confresa and Barra do Garcas), 1 by Marfrig in MT (Nova Xavantina)					
Supply chain details	(Confresa -	Indirectly supplied cattle to 2 slaughterhouses owned by JBS (Confresa - MT, Barra do Garças - MT), in 2019, through the linked property Fazenda dos Vieiras (São José do Xingu - MT)				
Other supply chain details	-					

The company Acauê Agropecuária is registered in São José do Xingu (PA) and received public investments from the Amazon Investment Fund (FINAM/SUDAM) to implement agriculture in the Araguaia Valley. The project was discovered to be inoperative, leading to a crime investigation requested by government of the state of Mato Grosso (1).

(1) http://www.al.mt.gov.br/docs/doc\_3918.pdf

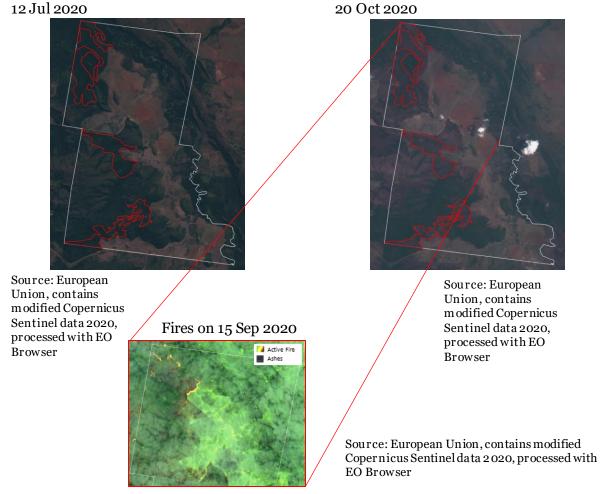
# **Amazon** biome

#### **Property Location**



Y ellow border – boundary of São Félix do Xingu (Pará)/ White border – boundary of Fazenda Gamela / Red dot – location of cleared area

#### Alert Imagery (before and after clearance)



# 4. Fazenda Gamela



São Félix do Xingu (Pará)

<b>General Information</b>						
Proporty: Posistwy CAP	Fazenda	a Gamela			9501733492327	
Property; Registry; CAR	CAR	PA-1507300-489E2	FAFF9E9459	8A24D5	085AF2604B1	
Size (ha); Coordinates	10,870			-51	.90000, 9.33963	
Land Clearance						
Period of clearing	12 Jul to	20 Oct 2020				
Size (ha); Coordinates	1,154	-51.911	80, -9.33959	1		
Inside Forest Code protected areas	Yes	1,154 ha inside de	eclared Legal	Reserve	and APP	
Type of vegetation	Ombrop	ohilous Open Forest				
Legal Status						
Embargoes	2 embargoes for illegal clearing of native vegetation and Yes use of fire without authorization (644 ha embargoed in their bordering property Fazenda Brusque do Xingu, in 2012; 231 ha embargoed in the linked property Fazenda Santa Teresinha II, in 2011)					
Environmental fines	Yes (other links)	2 fines: 1 for illegal d ha in Fazenda Brusq and 1 for illegal use o Santa Teresinha II, i	ue do Xingu, i f fire in Fazeı n 2011	in 2012; nda	BRL 7 ,070,000	
Natural Reserves	Yes	Next to Indigenous T	Territory Men	kragnot	i (Kayapó)	
Indigenous Lands	No	-				
Priority for biodiversity conservation	ı No					
Ownership	1.					
Company group		cuária Umuarama, Ag				
Other linked properties	16 farms, totaling at least 46,973 ha. In São Félix do Xingu (PA): Fazenda Flor da Mata (4,453 ha), Fazenda Souza (3,283 ha), Lo 26G (3,094 ha). In Canaã dos Carajás (PA): Fazenda Lagoa das Antas (32,584 ha), Fazenda Pouso do Sol (2,150ha), Sítio SH36, 38, 39 and 40 (465 ha). In Xinguara (PA): Fazenda Pedra Branc (944 ha). In Jacareacanga (PA): Fazenda Boi Verde (unknown area). In Vila Bela de Santíssima Trindade (MT): Fazenda Camp Alegre, Fazenda São Francisco e São Sebastião do Guaporé, Fazenda Marambaia, Fazenda Birigui (all unknown area). In No Bandeirantes (MT): Fazenda Santa Luzia (unknown area). In No Santa Helena (MT): Fazenda Santa Laura Vicuñas and Fazendas Reunidas (all unknown area)					
Supply Chain						
Main commodity	Beef					
Confirmed supply chain link, level or certainty, and trader	Y es		Medium	Marfrig	5	
Soy Main exporters (municipality)	Domest	ic Consumption (1009				
Warehouses within 50 km radius Supply chain details		ouses in 100 km radiu 25,180 MT), 1 by Tran			ropecuária Três	
Beef Main exporters (municipality)	Aliment (5%)	42%); Marfrig Global I tos (5,5%); Xinguara I	ndústria e Co	mércio (	2,5%); others	
Slaughterhouses sourcing from municipality	25 different meat processors sourced from São Félix do Xingu in g from 2019 e.g.: 4 owned by JBS (Marabá - PA, Redenção - PA, Santana do Araguaia - PA, Tucumã - PA), 1 owned by Marfrig (Tucumã - PA), 1 owned by Mercurio (Xinguara - PA)					
Supply chain details		tly supplied Marfrig in (Xinguara - PA), in 20		)throug	h Fazenda Pedra	
Other supply chain details	I-					

### **4. Fazenda Gamela** São Félix do Xingu (Pará)



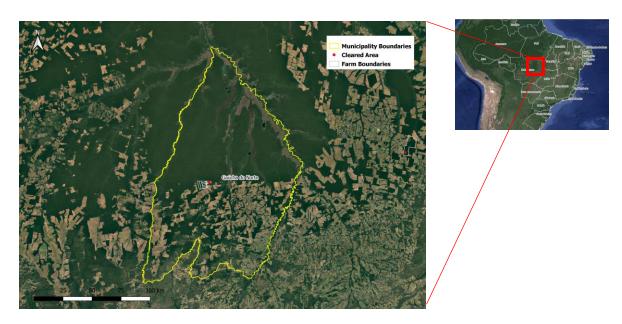
Umuarama group controls four livestock companies with farms in São Felix do Xingu (PA), Canaã dos Carajás (PA), Sapucaia (PA) and Barreiras (BA) (1). The group also owns car dealerships, operates real estate agencies and participates in the management of the Tocantins Export Processing Zone (ZPE Tocantins) (1). In total, 381 workers have been rescued from slave labor conditions in properties linked to Umuarama group (2). In 2017, the most recent operation rescued 23 workers from Fazenda Santa Laura, in Nova Santa Helena, Mato Grosso (3). Luiz Pereira Martins Pires, one of the shareholders of Umuarama group was sentenced to pay a fine for being part of a slave-labor scheme in Southern Pará (4). In 2018, the group was also sentenced to pay a BRL \$6 million fine in a court decision regarding violations of labor law (5).

Umuarama group shareholders are also linked to the Frigorífico Quatro Marcos, a beef processor with links to violations of labor laws in different plants (6). Quatro Marcos went bankrupt in 2008 and afterwards sold some of their plants to JBS. Luiz Pereira Martins Pires, shareholder of Umuarama, is the 101st largest deforesters on the Federal Environmental Agency's (IBAMA) list (7). He has already received BRL \$ 31 million in fines in 2007, 2010 and 2011 - all on linked properties in São Félix do Xingu (PA). Luiz Pereira Martins Pires is also involved in a Federal Police investigation (Operação Reis do Gado) for suspicion of participation in a corruption and money laundering scheme in Tocantins state (8). The prosecution indicates that two farms worth BRL \$60 million were donated to politicians to benefit Umuarama group in public tenders (9). In October 2019, a former governor of Tocantins was arrested by the Federal Police under the same operation (10). Luiz Pereira Martins Pires's son, currently the President of FIETO (the Industry Federation of the State of Tocantins), is also linked to a suspicious corruption scheme involving a judge from Tocantins who received a Hilux pickup truck from Tocantins's former governor, Marcelo Miranda. The pickup truck belonged to a dealership of Umuarama's group in Goiania (11).

In October 2019, the Federal Court of Pará ordered that the federal government did not have to pay for the expropriation of Fazenda Umuarama, a 33,000 hectare property located in the municipality of São Félix do Xingu (PA). This is because federal agents verified, during the survey of land data for the payment of compensation, that "the property records had been defrauded" (12).

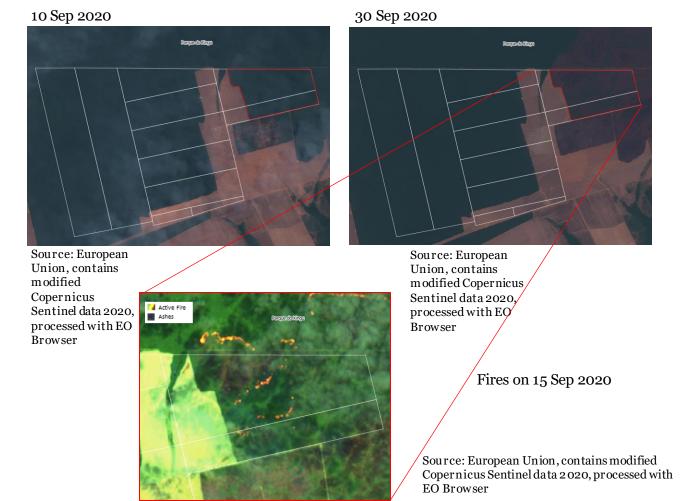
- (1) https://www.consultasocio.com/q/sa/agropecuaria-umuarama-ltda
- (2) https://reporterbrasil.org.br/2006/10/fazendeiro-que-ganhou-r-2-milhoes-por-usar-escravos-volta-a-atacar/
- $(3) \ https://g1.globo.com/mato-grosso/noticia/operacao-resgata-2.3-trabalhadores-em-fazenda-de-mt-e-mpt-pede-in-deniza cao-de-r-1.00-milhoes.ghtml$
- (4) http://www.prt15.mpt.mp.br/informe-se/boletins/2-uncategorised/677-trabalho-escravo-mpt-pede-indeniza cao-de-rational description of the properties of
- (5) http://prt23.mpt.gov.br/procuradorias/ptm-alta-floresta/1023-grupo-economico-familiar-de-mt-e-condenado-a-pa gar-r-6-milhoes-por-trabalho-escravo
- (6) https://reporterbrasil.org.br/2008/02/decisao-paralisa-atividades-de-frigorifico-do-grupo-quatro-marcos/
- (7) http://g1.globo.com/Amazonia/o,,MUL778368-16052,00-
- MINISTERIO+DO+MEIO+AMBIENTE+DIVULGA+LISTA+DOS+MAIORES+DESMATADORES+DA+AMAZO.html
- (8) https://www.tinoticias.com.br/estado/pf-nas-ruas-de-palmas-nesta-terca-cumprindo-tres-mandados-de-prisao/106169/
- (9) www.mpf.mp.br/to/sala-de-imprensa/docs/Deciso352559.2019.pdf
- (10) https://www.tunoticias.com.br/politica/marcelo-miranda-pai-irmao-e-mais-5-viram-reus-no-processo-da-operacao-reis-do-gado/98300/
- $(11) \ https://deolhonosruralistas.com.br/2\,o20/o6/o8/hilux-dada-por-ex-governador-liga-desembargador-do-tocantins-a-desmatadores-do-para/$
- (12) https://www.em.com.br/app/noticia/politica/2019/10/26/interna\_politica,1096083/agu-aponta-fraude-que-esticava-fazenda-no-para-em-300-kms.shtml

#### **Property Location**



Y ellow border – boundary of Gaúcha do Norte (Mato Grosso)/ White border – boundary of Fazenda V ó Jovita / Red dot – location of cleared area

#### Alert Imagery (before and after clearance)



# 5. Fazenda Vó Jovita



## Gaúcha do Norte (Mato Grosso)

Gene	ral Information					
Prope	rty; Registry; CAR	Fazenda V ć	ó Jovita			9501811891896
_	•••	CAR		-		
		5,754			-56	.59641, -13.02646
	Clearance					
	dofclearing	10 Sep to 3	o Sep 20:	20		
	na); Coordinates	605				55808, -13.00876
	e Forest Code protected areas	Yes			ide declared Legal Re	serve
	ofvegetation	Ombrophil	lous Fore	st transition		
Emba	rgoes	5 embargoes on linked farms for clearing a total of at least 4,000 ha of native vegetation without authorization, in 20 2015 and 2017. Embargoes on linked properties in Gaúch Norte (MT): 1 embargo in Fazenda Botuverá, in 2015; 1 embargo in Fazenda Barriga, in 2015; and 1 embargo in Fazenda São Vicente, in 2017				
Envir	onmental fines	Yes (other links)	4 fines for deforestation of 2,740 ha in 2009 and 3 other environmental fines in 2014 on linked properties in Gaúcha do Norte (MT)			
Natur	al Reserves	No	-			
Indige	enous Lands	Yes	Next to 2	Parque do Xin	gu	
		No				
Own	ership					
Comp	any group			ia, Bissoni Par ticipações, Gr	ticipações Societárias, upo Botuverá	Ipê
Other	linked properties	15 other properties, totaling 39,465 ha. In Gaúcha do Norte (MT): Fazenda Madre Paulina (1,590 ha), Fazenda Santa Paulina (1,960 ha), Fazenda Perotti (2,460 ha), Fazenda Mata Verde II (1,520 ha), Fazenda Brusque I e II (3,165 ha), Fazenda Vô Vicente (5,090 ha), Fazenda Botuverá (1,670 ha), Fazenda Bissoni (940 ha), Fazenda Barriga Verde (4,230 ha), Fazenda Porto Franco II e II (840 ha), Fazenda Boca da Mata (2,550 ha). In Paranatinga (MT): Fazenda Botuverá (10,400 ha). In Tesouro (MT): Fazenda Antinha (80 ha), Fazenda Córrego dos Bois (580 ha). In Guiratinga (MT): Fazenda Alto Alegre (2,350 ha)				
Supp	ly Chain				, ,,,,,,,,,,,,,,,,,,,,,,,,,,,,,,,,,,,,,	
	commodity	Multiple				
	rmed supply chain link, level of nty, and trader	Yes	Lo	w / High	Cargill, Bunge / Jl	BS, Marfrig
Soy	Main exporters (municipality)	Cargill (97				
	Warehouses within 50 km radius	Alvorada (7	78,399 M	T)	rgill (91,338 MT), 2 by	
	Supply chain details		_		than 35,000 ha of cro	p cultivation
Beef	Main exporters (municipality)	Marfrig (85	5%), JBS	(9.2%)		
	Slaughterhouses sourcing from municipality	and 2 owned by Marfrig (Paranatinga and Nova Xavantina, both in MT)				
	Supply chain details	Direct supplied cattle to 1 slaughterhouse owned by JBS (Água Boa - MT) and 1 slaughterhouse owned by Marfrig (Paranatinga - MT) in 2019				
Other	supply chain details	In 2014, an	n unknow do Leste	n property in ( and Rondonój	Gaúcha do Norte sold polis. Grupo Botuverá	corn to Bunge in

# **5. Fazenda Vó Jovita**Gaúcha do Norte (Mato Grosso)



This case is connected to Grupo Botuverá, which is active in the crop production, cattle, reforestation, and transportation industries (1). The Bissoni family, owner of Grupo Botuverá, is known in the agribusiness sector for having more than 30,000 hectares in crop plantations and more than 5,000 cattle herds (2). Vicente Bissoni, Botuverá's administrative and financial director, is a former planning and control manager at Bunge, where he worked for almost 5 years (3). A linked property, Fazenda Botuverá, also in Gaúcha do Norte (MT), has a community of more than 140 employees and their families live in a small village inside the property, which includes a school and a medical centre (4). In July 2020, an accidental fire event took place in Fazenda Botuverá (5).

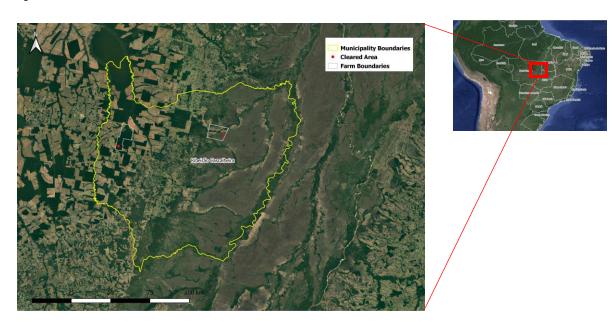
Grupo Botuverá is particularly powerful in the transportation sector, leading local associations and unions (6) (7). Botuvera's transportation company was accused by labor auditors of fraud related to the records of a trucker who died in an accident in April 2014. The trucker worked more than 12 hours per day, seven days a week, even on vacation days (8). The Bissoni family is closely related to the former national deputy Adilton Sachetti and participates actively in the local politics of the Rondonópolis municipality (9). In 2014, Santo Nicolau Bissoni donated BRL \$50,000 to Sachetti's electoral campaign (10), and in 2016, Adelino Bissoni became the president of Sachetti's party, PSB, in Rondonópolis (11).

- (1) http://botuvera.com/home
- (2) http://gauchanews.com.br/gaucha-do-norte/grupo-botuvera---a-historia-do-agricultor-que-achou-a-solucao-antes-do-problema-aparecer/7898864
- (3) https://www.linkedin.com/in/vicente-bissoni-402b243a/
- (4) http://g1.globo.com/mato-grosso/agrodebate/noticia/2014/05/familias-optam-por-vida-tranquila-em-comunidade-rural-de-mato-grosso.html
- (5) http://www.aguaboanews.com.br/noticias/exibir.asp?id=23594&noticia=gaucha\_do\_norte\_mais\_de\_150\_hectares\_de\_palha\_de\_milho\_sao\_destruidos\_durante\_incendio\_em\_fazendas
- $(6) \, https://www.atribunamt.com.br/2013/01/17/empresario-glomir-bissoni-e-o-novo-presidente-da-atc/presar$
- $(7) \, https://www.atribunamt.com.br/2020/01/10/trevao-transtornos-continuam-e-usuarios-esperam-via duto/2020/01/10/trevao-transtornos-continuam-e-usuarios-esperam-via duto/2020/01/10/trevao-transtornos-continuam-e-usuario-contin$
- (8) https://reporterbrasil.org.br/2015/03/transportadoras-escondem-jornadas-perigosas-ao-volante/
- (9) https://www.rdnews.com.br/blog-do-romilson/conteudo/conteudos/114831
- (10) https://reporterbrasil.org.br/2018/01/maioria-dos-deputados-recebeu-doacao-de-desmatadores-como-isso-reflete-na-sua-atuacao/
- (11) https://www.agoramt.com.br/2016/08/adelino-bissoni-e-astrid-sachetti-passam-com.andar-o-psb/

### 6. Fazenda Sevilha I and Fazenda Sevilha II Ribeirão Cascalheira (Mato Grosso)

Cerrado

**Property Location** 



Y ellow border – boundary of Ribeirão Cascalheira (Mato Grosso)/ White border – boundary of Fazenda Sevilha I and Sevilha II / Red dot – location of cleared area

#### Alert Imagery (before and after clearance)



Active Fire



Source: European Union, contains modified Copernicus Sentinel data 2020, processed with EO Browser



Source: European Union, contains modified Copernicus Sentinel data 2020, processed with EO Browser

Fires on 12 Sep 2020

Source: European Union, contains modified Copernicus Sentinel data 2 020, processed with EO Browser

# 6. Fazenda Sevilha I and Fazenda Sevilha II



Ribeirão Cascalheira (Mato Grosso)

Gene	ralInformation						
Prope	rty; Registry; CAR				nda Sevilha II 06A405CB44		14740006200 BCBC29BB8E
Size (h	a); Coordinates	10,316					5118,-12.71326
Land	Clearance	, 0					
Period	ofclearing	o7 Septo:	17 Oct 20	20			
Size (h	a); Coordinates	2,213				-51.99	535,-12.77243
Inside		Yes	2	2,213 ha	inside declar		
Туре о	fvegetation	Ombroph	ilous Fore	est trans	ition		
Legal	Status	•					
Embar	goes	No	_				
Enviro	onmental fines	No	-			-	
Natura	al Reserves	No	-				
Indige	nous Lands	No	-				
Priorit	y for biodiversity conservation	Very high					
Owne	rship	, ,					
Compa	any group	Agro Pecuária Noirumbá, Atlantis Consultoria e Assessoria Internacional, Taquari Agro Comercial					
Other 1	linked properties	2 other properties, totaling at least 14,915 ha. In Ribeirão Cascalheira (MT): Fazenda Campina Verde (5,315 ha); Fazenda Torrão de Ouro (unknown area). In Canarãna (MT): Fazenda São Pedro (9,600 ha)					
Suppl	y Chain						
Main c	ommodity	Soy					
Confir	med supply chain link level of						
	nty, and trader	No			-	-	
Soy	Main exporters (municipality)	CHS (100	%)		-		
	Warehouses within 50 km radius		MT), 1 by	Bunge (	lby ADM (62, 63,250 MT), 1		
	Supply chain details	-					
Beef	Main exporters (municipality)	JBS (90%)	), Marfrig	(5%), of	thers (5%)		
Slaughterhouses sourcing from municipality  5 different beef processors sourced from Ribeirão Cascalhe 2019 e.g. 3 owned by JBS in Mato Grosso (Agua Boa, Barra Garcas and Confresa), 2 owned by Marfrig in MT (Paranati and Nova Xavantina)						a, Barra do	
	Supply chain details	-					
Other	supply chain details	-					

# **6. Fazenda Sevilha I and Fazenda Sevilha II**Ribeirão Cascalheira (Mato Grosso)



Fazenda Sevilha is in a region known for land conflicts and disputes over land ownership. There is a lawsuit on the ownership of a portion of Fazenda Sevilha I and II because of controversies over property ownership documents. Allegedly, the property was illegally occupied and in August 2020 Agropecuária Noirumbá received a court order in favour of removing the occupiers (1). Antônio de Toledo Lara Neto, the owner of Agropecuária Noirumbá was previously a cattle producer in São Paulo and shifted to sugarcane production in 2003 (2). He is also involved in horseracing (3).

In 2007, Agropecuária Noirumbá filed a lawsuit against a farmer who set fire on his own property and the fire reached Fazenda Sevilha causing material and financial damages. At that time, part of the property was leased to Arantes Alimentos (linked to Premium Foods), which was a large meat company (4), but declared bankruptcy in 2019 (5). In 2011, the Public Prosecutor's Office of Mato Grosso state filed a lawsuit against Agropecuária Noirumbá for illegal deforestation on Fazenda Sevilha (I and II). Agropecuária Noirumbá was convicted and ordered to restore the cleared area, to pay a fine, and the company was blocked from receiving loans from public banks. However, Agropecuária Noirumbá contested the court decision stating that it was not the effective owner of the area, and the case is still unresolved (6). The owner of Agropecuária Noirumbá is involved in another lawsuit due to a conflict regarding the linked property Fazenda São Pedro in Canarãna (MT). The lawsuit was filed by Pedro Nardelli and Julia Nardelli, accusing Lara Neto of using armed guards to threaten and remove them from the area (7).

<sup>(1)</sup> https://portalquerenciahoje.wordpress.com/2020/08/28/apos-invasao-produtor-rural-da-fazenda-sevilha-aciona-juridico-obtem-liminar-e-aciona-equipe-de-segurancas/

 $<sup>\</sup>textbf{(2)} \ https://www.milkpoint.com.br/noticias-e-mercado/giro-noticias/tradicional-produtor-e-selecionador-de-holandes-troca-o-leite-pela-cana-16479n.aspx$ 

<sup>(3)</sup> https://www1.folha.uol.com.br/fsp/agrofolh/fa2208200016.htm

<sup>(4)</sup> https://www.jusbrasil.com.br/processos/100584677/processo-n-1508-7720088110079-do-timt

<sup>(5)</sup> https://www.diariodaregiao.com.br/ conteudo/2019/08/economia/rio\_preto\_e\_regiao/1163228-grupo-arantes-se-reabilita-e-sai-da-fase-judicial-de-recuperacao.html

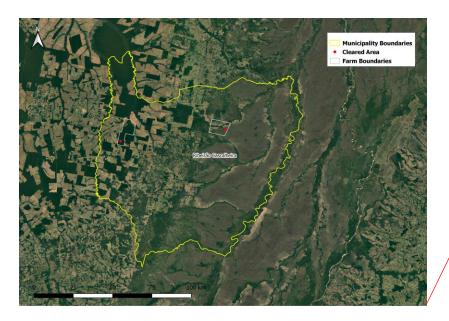
<sup>(6)</sup> https://www.tjmt.jus.br/ConsultaProcessual

<sup>(7)</sup> https://www.iusbrasil.com.br/processos/99318359/processo-n-729-8320128110079-do-timt

# **7. Fazenda Santana**Ribeirão Cascalheira (Mato Grosso)



#### **Property Location**





Y ellow border – boundary of Ribeirão Cascalheira (Mato Grosso)/ White border – boundary of Fazenda Santana / Red dot – location of cleared area

#### Alert Imagery (before and after clearance)

03 Aug 2020

17 Oct 2020



Source: European Union, contains modified Copernicus Sentinel data 2020, processed with EO Browser



Source: European Union, contains modified Copernicus Sentinel data 2020, processed with EO Browser

# **7. Fazenda Santana**Ribeirão Cascalheira (Mato Grosso)



<b>General Information</b>						
	Fazenda	Santana			9011131074845	
Property; Registry; CAR	CAR	MT-5107180	-D175392	:C84A8477891	B889F31D1A5104D	
Size (ha); Coordinates	10,219				-51.41530, -12.69122	
Land Clearance						
Period of clearing	03 Aug to	o 17 Oct 2020				
Size (ha); Coordinates	895				-51.37807, -12.703500	
Inside Forest Code protected areas	No		-	-		
Type of vegetation	Savanna	Park				
<b>Legal Status</b>						
Embargoes	No		-			
Environmental fines	No		-		-	
Natural Reserves	No		-			
Indigenous Lands	No		-			
Priority for biodiversity conservation	Extreme	ly high				
Ownership						
Company group	Empreen	om Pedrito Agropecuária, Teb Empreendimentos e Participações, Odb mpreendimentos e Participações, Monte Verde Empreendimentos, ozil Equipamentos Industriais, Onix Cook				
Other linked properties					om Pedrito (17,545 ha)	
Supply Chain	r other p	roperty in earl	arunu (W	r). r uzendu De	711 1 carito (17,5,45 na)	
Main commodity	Beef					
Confirmed supply chain link, level of certainty, and trader				High	JBS, Marfrig	
Soy Main exporters (municipality	)CHS (10	0%)				
Warehouses within 50 km radius	12 wareh	ouses e.g. 3 ov	vned by B	om Futuro Ag	ricola (133,000 MT)	
Supply chain details	-					
Beef Main exporters (municipality						
Slaughterhouses sourcing from municipality	5 different beef processors sourced from Ribeirão Cascalheira in 2019 e.g. 3 owned by JBS in Mato Grosso (Água Boa, Barra do Garças and Confresa), 2 owned by Marfrig in MT (Paranatinga and Nova Xavantina)					
Supply chain details	Fazenda Santana indirectly supplied 2 slaughterhouses owned by JBS (Água Boa - MT and Barra do Garças - MT) and 1 slaughterhouse owned by Marfrig (Nova Xavantina - MT), through a linked property Fazenda Dom Pedrito (Canarãna - MT), in 2018 and 2019					
Other supply chain details	-					

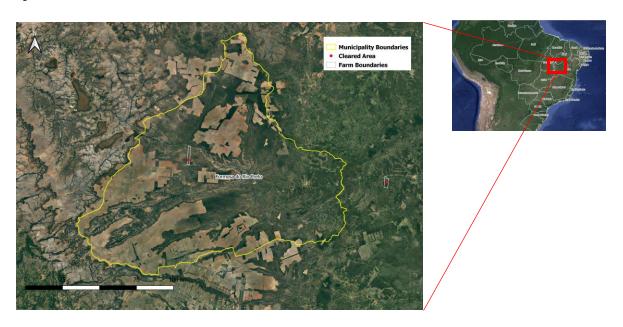
This property's CAR registry is declared by João Carlos Bossle Caminha (1). João is linked to the Berni family, the owners of Fazenda Santa under alert in this case, through its own company, Onix Cook (2) and through the Berni family company Cozil. Both companies are operating in the industrial equipment sector and are located in the same city, Itaquaquecetuba (SP) (3). Cozil is owned by the three Berni brothers Tito, Oneri and Izaías Berni and is an important services supplier to public institutions, earning BRL \$25.8 million from 153 public contracts, most of them with Petrobrás (4). João Carlos Bossle Caminha also competes for public bids in industrial kitchen equipment – and has previously won bids for Cozil's devices (5).

- (1) https://monitoramento.sema.mt.gov.br/simcar/tecnico.app/publico
- (2) http://inoxcook.com.br/
- (3) https://cozil.com.br/
- (4) http://portaldatransparencia.cgu.gov.br/licitacoes/33003360/pessoa-
- $ju\ ridica/5\,41778\,8600\,0172? paginacaoSimples=true\&tamanhoPagina=\&offset=\&direcaoOrdenacao=asc\&colunasSelecionadas=linkDetalhamento%2Corgao%2CunidadeGestora%2CnumeroLicitacao%2CdataAbertura&id=2\,4439146$
- (5) http://dap.araquari.ifc.edu.br/wp-content/uploads/sites/3/2016/12/9-Inoxcook.pdf

# **8. Fazenda Santo Cristo II**Formosa do Rio Preto (Bahia)



#### **Property Location**



Y ellow border – boundary of Formosa do Rio Preto (Bahia)/ White border – boundary of Fazenda Santo Cristo II / Red dot – location of cleared area

#### Alert Imagery (before and after clearance)

03 Jun 2020



Source: European Union, contains modified Copernicus Sentinel data 2020, processed with EO Browser 21 Oct 2020



Source: European Union, contains modified Copernicus Sentinel data 2020, processed with EO Browser

## 8. Fazenda Santo Cristo II





Genera	lInformation						
		Fazenda Sant	o Cristo II		9501658914288		
Property	y; Registry; CAR	C'AR	11105-EFB4D3BB4 11105-2F1DBE038:				
Size (ha)	); Coordinates	1,881			-45.92151, -10.86510		
Land C	learance						
Period o	fclearing	03 Jun to 21 (	Oct 2020				
Size (ha)	); Coordinates	777			-45.92368, -10.89597		
	orest Code protected areas	No	-	-			
Type of v	vegetation	Wooded Sav a	ınna				
Legal S	tatus						
Embargo	oes	Y es (other links)  3 embargoes on a linked farm (Fazenda Santa Rita de Cássia, Barreiras - BA) for deforestation without propauthorization in 2008					
Environ	mental fines	Yes (other links)	4 environmental fines: 2 on the property Fazenda Santa Rita de Cássia in Barreiras (BA) in 2008 for ther illegal deforestation of 35.37 hectares, and 2 on a property in São Desidério (BA) in 2008 and 2010, for illegal deforestation of 160 hectares and for non-compliance of an embargo				
Natural i	Reserves	Yes	Área de Proteção	Ambiental do	Rio Preto		
Indigen	ous Lands	No	-				
<b>Priority</b>	for biodiversity conservation	Extremely hi	gh				
Owners	ship						
Compan	y group	JPR Agrícola	registered in Luís I	Eduardo Maga	lhães (BA)		
Other lir	nked properties	Fazenda Sant (1,200 ha); Faz (332 ha); Faz (1,546 ha). In	azenda Santa Rosa enda São João (5,6	. In Barreiras II (810 ha); Fa 31 ha); Fazend alhães: Fazen	nosa do Rio Preto: : Fazenda Santa Rosa I azenda Santa Rosa III la São João III, IV, V e VI da San Michel (625 ha).		
Supply	Chain						
Main co	mmodity	Multiple					
	ed supply chain link, level of y, and trader	Yes		High / Low	Cargill / JBS		
Soy Ma	ain exporters (municipality)	Bunge (27%). Consumption		aggi (11%), Car	gill (6%), Domestic		
	arehouses within 50 km dius				rcial Agrícola (800,000 ed by Amaggi (50,000		
Su	pply chain details	Cargill has confirmed a sourcing relationship with this property. In 2014, the same owner applied for rural insurance for soy production in another property in Barreiras (BA)					
Beef Ma	ain exporters (municipality)	y) JBS (100%)					
	ughtarhausas sauraing fram	9 different be	efprocessors sour	ced from Forn	nosa do Rio Preto in 2019		
Sla	augmennouses sourcing nom		_				
	unicipality		oy Frigorifico Regio	nal de Alagoi:	nhas, 1 by IPSE		
mι	-	e.g. 1 owned l A linked farm	, Fazenda São João	(Barreiras - I	nhas, 1 by IPSE BA) is active on cattle ronmental fines in 2008		

### 8. Fazenda Santo Cristo II

### Formosa do Rio Preto (Bahia)



Fazenda Santo Cristo II was also a case from Rapid Response Report 12, and after its publication, Cargill has confirmed a trading relationship with the property. The Rambo family, owner of Fazenda Santo Cristo II, is originally from Santo Cristo (RS) (1). One of the family members belongs to the financial council of Bahia's Farmers and Irrigation Association (AIBA) (2) and is listed as a public supplier of "cereals" to the Brazilian Army (unit in Barreiras, Bahia) (3). A linked property in Barreiras (BA), had rural insurance linked to soy production in 2014 (4). There is a possible connection to JPR Agrícola (soy), owned by another member of the Rambo family and based in Luis Eduardo Magalhães (BA). Rambo's family members own a cargo transport company, the Rodo Rambo, based also in Luis Eduardo Magalhães (BA) (5).

In 2017, Ildo João Rambo was prosecuted for environmental fraud on the bordering farm Fazenda Santo Cristo, also in Formosa do Rio Preto, together with Aristides Queiroz Nogueira (6), who was arrested in 2017 for trying to destroy a neighbour's fence related to land grabbing (7). However, the land in Formosa do Rio Preto is under dispute between Aristides Queiroz Nogueira, Ildo João Rambo and Canabrava Agropecuária (8). Canabrava Agropecuária, based in the State of Minas Gerais, was allowed by Inema (the environmental agency of the State of Bahia) to clear 3,519 hectares on an unknown property in Formosa do Rio Preto. Canabrava's CEO is the grandson of a politician and former Brazilian ambassador to Paraguay. He led the negotiations with Chongqing Grain Group Corp, a Chinese state sector of agricultural commodities, to attract investment into a specific region of Minas Gerais, the "triângulo Mineiro." Controller of Universo Verde Agronegócios, Chongqing owns at least 100 thousand hectares of land in Brazil (9). In January 2019, Ildo João Rambo entered with a lawsuit against Ibama in Brazil's Supreme Court (10).

Ildo João Rambo had three embargoed areas for environmental degradation (2014, 2015, and 2017) within its properties in Barreiras (BA). There is an environmental license for "legal" removal of 3,744 ha of native vegetation for the implementation of cattle ranching activities in a bordering farm under the same ownership, Fazenda Santo Cristo, active until 25/07/2019 (11), which could be linked to the deforestation pointed in previous Rapid Response reports 1 and 5 (12, 13). In 2012, Ildo João Rambo received a license to grow eucalyptus in Fazenda São João in Barreiras (BA) (14).

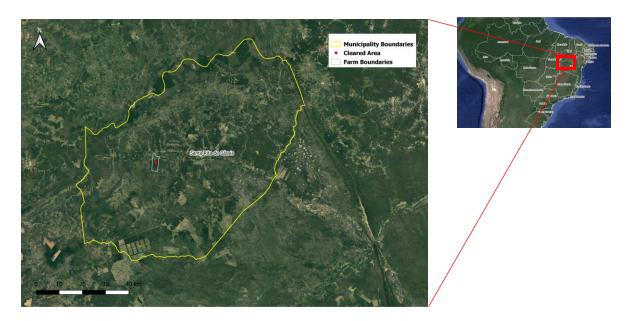
- (1) http://www.novoeste.com/index.php?page=destaque&op=readNews&id=6112
- $\textbf{(2)} \ https://jornalnov.afronteira.com.br/canais/cidade/assembleia-elege-nova-diretoria-e-o-conselho-fiscal-da-aiba-e-do-instituto-aiba/$
- (3) http://compras.dados.gov.br/fornecedores/doc/fornecedor\_pf/170807
- (4) http://www.agricultura.gov.br/assuntos/riscos-seguro-rural/documentos-seguro-rural/Bahia\_PSR.xlsx
- (5) https://www.brasilenpj.com/empresa/rodo-rambo-transporte-de-cargas-ltda/c9qAk5qwD
- (6) https://www.mp.ba.gov.br/sites/default/files/biblioteca/diariojustica/20180504.pdf
- (7) https://www.blogbahia.com/2017/12/policia-militar-de-formosa-do-rio-preto.html
- (8) https://www.jusbrasil.com.br/diarios/documentos/520424028/andamento-do-processo-n-0000035-5220078050081-reintegracao-manutencao-de-posse-14-11-2017-do-tiba?ref=topic\_feed
- (9) https://deolhonosruralistas.com.br/2020/07/22/autorizacoes-para-desmatamento-na-bahia-incluem-gigante-da-celulose-e-fazendeiro-parricida/
- $(10) \ https://www.jusbrasil.com.br/diarios/documentos/667036885/andamento-do-processo-n-1148-0720164013303-acao-ordinaria-24-01-2019-do-trf-1$
- (11) http://dovirtual.ba.gov.br/egba/reader2
- (12) http://www.mightyearth.org/wp-content/uploads/Rapid-Response\_Soy-and-Cattle\_Report-1.pdf
- (13) http://www.mightyearth.org/wp-content/uploads/Rapid-Response\_soy-and-cattle\_report-5.pdf#new\_tab
- (14) https://www.barreiras.ba.gov.br/diario/pdf/diario1407.pdf

# 9. Fazenda Sobradinho

Santa Rita de Cássia (Bahia)



#### **Property Location**



Y ellow border – boundary of Santa Rita de Cássia (Bahia)/ White border – boundary of Fazenda Sobradinho / Red dot – location of cleared area

#### Alert Imagery (before and after clearance)

03 Jun 2020



Source: European Union, contains modified Copernicus Sentinel data 2020, processed with EO Browser

21 Oct 2020



Source: European Union, contains modified Copernicus Sentinel data 2020, processed with EO Browser

# **9. Fazenda Sobradinho**Santa Rita de Cássia (Bahia)



<b>General Information</b>						
	Fazenda Sobradinho			3010940033442		
Property; Registry; CAR	CAR	BA-2928406-4F9D4A9E9I	EC348;	39B50EB892E280B7AF		
Size (ha); Coordinates	1,878			-44.69713, -11.03535		
Land Clearance						
Period of clearing	03 Jur	to 21 Oct 2020				
Size (ha); Coordinates	645			-44.69531,-11.03418		
Inside Forest Code protected areas	No					
Type of vegetation	Decidu	ıal Seasonal Forest				
<b>Legal Status</b>						
Embargoes	No	-				
Environmental fines	No	-		-		
Natural Reserves	Yes	Área de Proteção Ambienta	al do Ri	io Preto		
Indigenous Lands	Yes	Next to the Indigenous Ter (Atikum)	ritory l	Fazenda Jenipapeiro		
Priority for biodiversity conservation	Extre	nely high				
Ownership						
Company group	Gauna	y Agropecuária, Frigorífico l	Ipê			
11 other properties, totaling 21,069 ha. In S (BA): Fazenda Santa Jacira (2,842 ha), Faz (2,245 ha), Fazenda Taquari (1,240 ha), Faz Other linked properties (1,100 ha), Fazenda Mangabeiras (180ha), (360 ha), Fazenda Alvorada (220 ha), Fazenda Boa Sorte (225 ha), Fazenda Itapa Fazenda Ipê (12,000 ha)				azenda Santa Jacira III Fazenda Eldorado ), Fazenda Conquista zenda Mimosa (262 ha),		
Supply Chain						
Main commodity	Multip	le				
Confirmed supply chain link, level of certainty, and trader	No	-		-		
Soy Main exporters (municipality)	Domes	stic Consumption (100%)				
Warehouses within 50 km radius	5 ware	houses e.g.1 ownedby Cana	abrava	Agrop (3,000 MT)		
Supply chain details	Has a license for soy cultivation in a linked farm (Fazenda Jatobá, in Santa Rita de Cássia - BA), issued in 2019					
Beef Main exporters (municipality)	JBS (1	00%)				
Slaughterhouses sourcing from municipality	n  -					
Supply chain details	Ownership links to the regional slaughterhouse Frigorífico Ipê (Barreiras - BA)					
Other supply chain details	-					

## 9. Fazenda Sobradinho





Fazenda Sobradinho owners are linked to Agropecuária Gaunay and Frigorífico Ipê, one of the largest beef processors in operation in Bahia state and with a license for beef exporting (1). Stefan Zambrod, one of the owners of Agropecuária Guanay and CEO of Ipê Group, was the president of the Association of Cattle Breeders from West Bahia (ACRIOESTE) from 2017-2018 (2).

In 2019, an official delegation from Indonesia and Cuba visited Fazenda Ipê, another linked property to this case, to prospect beef imports (3). Fazenda Ipê is a 12,000 hectares property with a 10,000 cattle herd (Nelore and Angus races) in Santa Rita de Cássia (Bahia). The property uses artificial insemination techniques, produces bovine feed from cotton and produces biogas and biodiesel as well (4). Ipê Group also owns Ipê Foods, a store brand for high quality processed beef products (5).

<sup>(1)</sup> https://jornalnova fronteira.com. br/desta que/frigorifico-ipe-assume-planta-frigorifica-do-antigo-fribarreiras/linearity from the complex of the comp

<sup>(2)</sup> http://oestepecuaria.com.br/2018/07/23/pecuaria-cresce-no-oeste-baiano/

<sup>(3)</sup> https://www.cnabrasil.org.br/noticias/delegacao-estrangeira-visita-fazenda-de-pecuaria-de-corte

<sup>(4)</sup> https://www.cnabrasil.org.br/noticias/delegacao-estrangeira-visita-fazenda-de-pecuaria-de-corte

<sup>(5)</sup> https://ipefoods.com.br/quem-somos/



**Deforestation and land clearance -** Any land use change classified as loss of native vegetation by deforestation alert systems

**Agrarian conflicts** - Includes conflicts regarding land tenure, natural resources (water, forests), slave labor, and other human rights violations

**Embargoed areas -** Areas where any kind of activity is suspended or unauthorized by the Federal Environmental Agency (IBAMA) oftentimes due to environmental degradation

**Environmental fines** - List of environmental infractions that resulted in fines addressed to the owner of the property

Forest Code protected areas - Areas defined by the Brazilian Forest Code that have mandatory conservation status on private properties. These include  $Legal\,Reserves$  [80% Amazonia biome, 35% Cerrado biome inside Legal Amazon, 20% other areas] and  $Permanent\,Preservation\,Areas$  (APP) linked to water and soil conservation (close to river bases, wetlands, slopes, and high hills.) The Legal Reserve and APP areas considered in this report are those self-declared within the Cadastro Ambiental Rural (CAR) system – Brazil's environmental registration system. In some cases, the CAR was also used to find information on ownership because even if it is a self-declared document, sometimes, it provides the most recent information on the probable ownership of a property

**Illegal deforestation** - Any deforestation event occurring without authorization from the stateor Federal Environmental Agency, or any deforestation that is inside a Legal Reserve or Permanent Preservation Area (APP)

**Natural Reserves -** Officially recognized Natural Reserves according to the National System of Natural Reserves (SNUC – Sistema Nacional de Unidades de Conservação). The SNUC determines jurisdiction of the area - federal, state or local government, or private owner - and how the natural resources may be used by whomin each of the natural reserves' categories

**Indigenous lands -** Lands under FUNAI (Nacional Foundation for Indigenous People) where local Indigenous populations have customary rights to the land and outside development is prohibited

**Priority for biodiversity conservation -** Brazilian Ministry of Environment (MMA) lists the biodiversity hotspots in Brazil and the priority of actions for biodiversity conservation in these areas

\* \* \* \*

The Rapid Response program has received support, in part, from the International Climate and Forest Initiative (NICFI) scheme managed by the Norwegian Agency for Development Cooperation (Norad). This report does not necessarily reflect the standpoints of Norad.

The work of Mighty Earth is supported by Waxman Strategies. Waxman Strategies' work on forest conservation is funded in part by Aidenvironment. Waxman is required under 22 U.S.C. § 614 to disclose that this material is distributed on behalf of the aforementioned organization, working under grant from the Norwegian Agency for Development Cooperation. Additional information is on file with the Department of Justice, Washington, D.C.